

togetherforbetter

Planning and Zoning Overview 01.11.2025

Dept. of Comprehensive Planning

- Director: Sami Real
- Deputy Director: Jennifer Ammerman
- Planning Managers:
 - Jason Allswang
 - Martin Gies
- Number of Divisions: 4
- Number of Employees: 55

Divisions within Comprehensive Planning

Administration

Administrative Support, Human Resources, Agenda Processing, Records Management

Advanced Planning

Master Plan and Title 30, GIS, Federal Lands Program, Parks Trails & Open Space, Population and Demographics

Current Planning

Primarily reviews development proposals for conformance with the Master Plan and Title 30

Zoning Plans Examination

Reviews building permits for conformance with land use approvals and Title 30

Main Functions of Comprehensive Planning

Planning

- Division: Advanced Planning
- Purpose/Goal; Establish and maintain a long-term, general policy plan to frame the vision for, and guide for the physical development of, unincorporated Clark County through the Master Plan and Unified Development Code (Title 30).

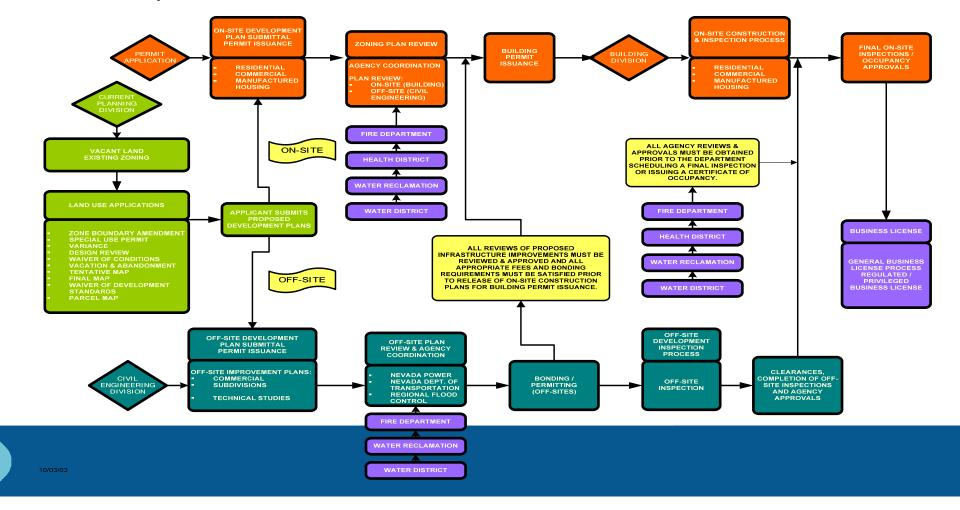
Zoning

- Division(s): Current Planning and Zoning Plans Examination
- Purpose/Goal: Review development proposals for conformance with the County's Master Plan and Title 30.





Development Process



Advanced Planning vs. Current Planning

Advance Planning

- Maintains Master Plan and Title 30
- Federal Lands Program (SNPLMA, BLM land sales and reservations)
- Prepares annual population estimates
- Prepares and maintains GIS maps and tools
- Conducts high-level planning for parks and trails

Current Planning

- Zoning Counter support and application intake
- Reviews development applications for conformance with the Master Plan and Title 30.
- Planning verification for Business Licenses

Master Plan Vs. Zoning

Master Plan

- Policy document for the physical development of unincorporated Clark County
- Goals and Policies implement the vision for Clark County's future
- Core Values structure for organization of Goals and Policies

Title 30

- Regulatory document for the physical development of unincorporated Clark County
- Zoning regulates the types of uses and development standards

Master Plan

Required by NRS 278 & includes 9 elements:

- Conservation
- Historic Preservation
- Housing
- Land Use
- Public Facilities and Services
- Recreation and Open Space
- Safety
- Transportation
- Urban Agriculture

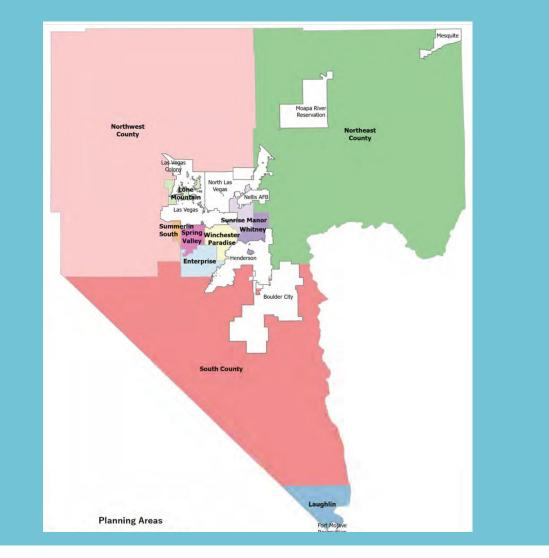
Six Core Values

Along with supporting goals and policies, they provide the framework for elements of the Master Plan.



Master Plan

- 11 Planning Areas:
 - Enterprise
 - Laughlin
 - Lone Mountain
 - Northeast County
 - Northwest County
 - South County
 - Spring Valley
 - Summerlin South
 - Sunrise Manor
 - Whitney
 - Winchester/Paradise



Land Use Element

- Land Use:
 - Guide for land use decisions
 - Describes appropriate uses, densities and/or intensities
 - Comprised of individual planning areas
 - Each planning area has their own land use plan

• 15 Land Use Categories

- 5 Single-Family Residential categories with density range of .5 to 8 du/ac
- 2 Multiple-Family Residential categories with densities greater than 8 du/ac
- 3 Commercial categories
- 2 Industrial categories
- 4 "other" categories (Agriculture, Open Lands, Public Use, Specific Plan)

Land Use Plan Categories

Neighborhoods



Commercial and Mixed-Use



Employment



dustrial Employment

Agriculture

Other



Open Lands Public Use Major Projects (incl. Summerlin South)



Supporting Land Uses Accessory dwelling units and neighborhood-serving public facilities, such as parks, trails, open space, places of assemb schools, libraries, and other complementary uses Density Up to eight dwelling units per acre **Conforming Zoning Districts** RS80, RS40, RS20, RS10, RS5.2, RS3.3, PF

Characteristics

- While most existing Mid-Intensity Suburban Neighborhoods are comprised predominantly of detached single-family homes on small lots, a greater mix of lot sizes and attached units is desired as new neighborhoods are developed Common amenities provide opportunities for residents to recreate and gather, off-setting smaller lot
- sizes · Detached sidewalks, high comfort bicycle facilities, and trail connections encourage walking and biking May include existing mobile home parks
- Transit service is typically limited to major corridors nearby

Primary Land Uses Mix of retail, restaurants, offices, service commercial, and other professional services Supporting Land Uses Public uses such as parks, trails, open space, places of assembly, schools, libraries, and other complementary uses

Neighborhood Commercial (NC)

Residential Density Not applicable

-8

-

- -

Conforming Zoning Districts CN, CP, CG, PF

Characteristics

 Provides opportunities for compact nodes of low-intensity retail, services, and offices that serve residents of the immediate neighborhood(s) · Pedestrian- and bicycle-friendly site layout with direct connections to adjacent uses and designated bicycle and pedestrian routes between bus stops, sidewalks along major streets, and entrances of commercial husi

Building heights typically range from one to two stories, but may be up to three stories in some locations

Siting is encouraged where access to transit exists or is planned



· Scale and intensity of uses should be mitigated where centers are adjacent to existing or planner

• / • _





-

.

۲



OS, PF

- Characteristics · Public uses are owned and managed by Clark County or other local or regional entities
- · Siting of public facilities should be determined based
- associated with the proposed facility on adjacent uses





Public Use (PU)

Primary Land Uses Parks, trails, open space, public safety facilities, transportation facilities, public schools, universities, medical facilities, libraries, utilities, and other public-serving uses

Conforming Zoning Districts

Y

indestria

Business Employment (BE)

Office, distribution centers, warehouse/flex space

Primary Land Uses

five stories

CP, IP, IL, PF

Characteristics

technology, and light-industry

Conforming Zoning Districts

ancillary commercial uses

corridors, and railroads

uses and location

neighborhoods and rights-of-way

Includes opportunities for stand-alone office parks or single-user campus facilities

Loading docks and other more intensive uses should be sited to minimize impacts on adjacent residential

Pedestrian, bicycle, and transit access varies based on

Concentrated near airports, major transportation

on the scale of the facility and the potential impacts





Land Use and Zoning

Zoning Designations tie the Land Use Plan to the Development Code (Title 30).

CONFORMING ZONING DISTRICTS

The conforming zoning districts for each land use category are depicted in the following table:

Land Use Categories	Conforming Zoning Districts
RESIDENTIAL	
Outlying Neighborhood (ON) - up to 0.5 du/ac	RS80, PF
Edge Neighborhood (EN) - up to 1 du/ac	RS80, RS40, PF
Ranch Estates Neighborhood (RN) - up to 2 du/ac	RS80, RS40, RS20, PF
Low-Intensity Suburban Neighborhood (LN) - up to 5 du/ac	RS80, RS40, RS20, RS10, RS5.2, PF
Mid-Intensity Suburban Neighborhood (MN) - up to 8 du/ac	RS80, RS40, RS20, RS10, RS5.2, RS3.3, PF
Compact Neighborhood (CN) - up to 18 du/ac	RS80, RS40, RS20, RS10, RS5.2, RS3.3, RS2, RM18, PF
Urban Neighborhood (UN) - greater than 18 du/ac	RM18, RM32, RM50, PF

COMMERCIAL	
Neighborhood Commercial (NC)	CN, CP, CG, PF
Corridor Mixed-Use (CM) - allows less than 18 du/ac	CP, CG, CC, CU, PF
Entertainment Mixed-Use (EM) - allows 18 or more du/ac	RM18, RM32, RM50, CP, CG, CC, CU, CR, PF

EMPLOYMENT	
Business Employment (BE)	CP, IP, IL, PF
Industrial Employment (IE)	CP, IP, IL, IH, PF

OTHER	
Agriculture (AG)	RS80, RS40, AG, PF
Open Lands (OL)	OS, PF
Public Use (PU)	OS, PF

Regulations consist of :

- Zoning Districts
- Use Regulations
- Development Standards
- Administration and Procedures

These regulations implement the Master Plan and provide the physical framework for development within Clark County ADOPTED AUGUST 2023 EFFECTIVE JANUARY 1, 2024 LATEST AMENDMENT NOVEMBER 20, 2024

Clark County, Nevada Title 30: Unified Development Code



Zoning Districts

Contains general descriptions and development standards for each district such as lot size, setbacks, height, and other district specific regulations.

- 7 Single-Family Districts (RS80, RS40, RS20, RS10, RS5.2, RS3.3, RS2)
- 3 Multi-Family Districts (RM18, RM32, RM50)
- 6 Commercial Districts (CN, CP, CG, CC, CU, CR)
- 3 Industrial Districts (IP, IL, IH)
- 3 Special Districts (AG, OS, PF)
- 9 Overlay Districts (Adult Business, Airport Airspace, Airport Environs, Historic Designation, Maryland Parkway, Neighborhood Protection, Planned Community, Red Rock, Spring Mountain)

Use Regulations

Identifies the land uses allowed in the Zoning District and establishes standards that apply to certain unique characteristics or impacts.

- Accessory and Temporary Uses
- Residential Uses
- Agricultural Uses
- Civic and Institutional Uses
- Commercial Uses
- Industrial Uses
- Public and Quasi-Public Uses

Development Standards

Contains development standards for various aspects of development. Development standards include, but are not limited to:

- Landscaping
- Buffering and Screening
- Fences and Walls
- Parking
- Site and Building Design
- Residential Adjacency

Administration and Procedures

Provides consistent, equitable procedures for the administration of Title 30:

- Outlines requirements for compliance with Open Meeting Law (NRS 241) and NRS 278 statutes.
- Describes the decision-making process for each application type
- Includes general and application specific guidance and findings.
- Standards and Procedures for Master Plan Updates and Amendments. All Master Plan Updates and/or Amendments requires Planning Commission and Board action.

Application Types

30.06.02 SUMMARY TABLE OF REVIEW PROCEDURES

KEY: R= Review and Recommendation D= Review and Decision				[brackets]= Public Hearing 🖌 = required						
		Pre-Submittal Conf.	Notice ^[1]			Review and Decision-Making Bodies				
Procedure	Reference		Newspaper	Mailed	Posted	Sign	Dept. and/or Agency Staff	Town Boards	Commission ्य	Board
PLAN AND ORDINANCE A	MENDMEN	TS								
Master Plan Amendment	§30.06.04A	√ [3]	×	1	×		R	R	[D]	[D]
Rezone (Zone Change)	§30.06.04B	√ [3]	1	*	~	×	R	R	[R]	[D]
Title 30 Text Amendment	§30.06.04C				~		R	R	[R]	[D]
APPLICATION TYPES										
Admin. Design Review	§30.06.05A						D			
Design Review	§30.06.05B	√ [3]		1	×		R	R	[R]/[D]	[D]
Planned Unit Development (PUD)	§30.06.05C	√ [3]		~	~		R	R	[R]	[D]
Special Use Permit	§30.06.05D	✔[3]	√ [3]	1	✓	√ [3]	R	R	[R]/[D]	[D]
Concept Specific Plan	§30.06.05E	~		~	~	×	R	R	[R]	[D]
Specific Plan	§30.06.05F			✓	✓	×	R	R	[R]	[D]
Temporary Use	§30.06.05G						D			
FLEXIBILITY AND RELIEF										
Admin. Extension of Time	§30.06.06A						D			
Extension of Time	§30.06.06B			1	~		R	R	[D]	[D]
Minor Deviation	§30.06.06C						D			
Variance	§30.06.06D			~	~		R	R	[R]/[D]	[D]
Waiver of Conditions	§30.06.06E			√ [3]	1		R	R	[D]	[D]
Waiver of Development Standards	§30.06.06F			~	~		R	R	[R]/[D]	[D]
SIGN PROCEDURES										
Sign Design Review	§30.06.07A			×	×		R		[D]	[D]
Administrative Sign Design Review	§30.06.07B						D			
OTHER APPLICATIONS										
Annexation	§30.06.08A			×	×		R	R		D
Title 30: Unified Develop August 2023	ment Code								2	19

Most Common

- Master Plan Amendment (PA)
- Zone Change (Rezone) (ZC)
- Use Permit (UC)
- Waiver of Development Standards (WS)
- Design Review (DR)
- Sign Design Review (SDR)
- Extension of Time (ET)
- Waiver of Conditions (WC)

*ZC, UC/WS/DR, SDR are separate applications

Application Types

Table 30.06-1: Summary Table of Review Procedures										
KEY: R= Review and Recommend	KEY: R= Review and Recommendation D= Review and Decision [brackets] = Public Hearing \checkmark = required									
				Noti	ce ^[1]		Review and Decision-Making Bodies			odies
Procedure	Reference	Pre-Submittal Conf.	Newspaper	Mailed	Posted	Sign	Dept. and/or Agency Staff	Town Boards	Commission	Board
Application for Review	§30.06.08B			1	~		R	R	[D]	[D]
Development Agreement										
Negotiated	§30.06.08C		~		~		R			[D]
Standard	§30.06.08C		~		~		R			[D]
Street Name or Numbering System Change	§30.06.08D			1	~		R	R	[D]	
Administrative Street Naming	§30.06.08E						D			
Vacation and Abandonment	30.06.08F		×	×	~		R	R	[R]/[D]	[D]
Zoning Compliance	§30.06.08G						D			
SUBDIVISION/PUBLIC WC	ORKS PROCE	DURES								
Major Subdivision										
Tentative Map	§30.06.09A				~		R	R	R/D	D
Final Map Technical Review	§30.06.09B						D			
Final Map Mylar	§30.06.09C						D			
Minor Subdivision										
Parcel Map Review	§30.06.09D						D			
Parcel Map Technical Review	§30.06.09E						D			
Parcel Map Mylar	§30.06.09F						D			
Reversionary Maps							D			
Reversionary Map Technical Review	§30.06.09G						D			
Reversionary Map Mylar	§30.06.09H						D			
Boundary Line Adjustment	§30.06.09I						D			
Extension of Time, Public Works	§30.06.09J						D			
Separate Documents	§30.06.09L						D			
Vacation of Patent Easement	§30.06.09M						D			
Minor Deviation, Public Works	§30.06.09N						D			
Las Vegas Boulevard South Survey	§30.06.09O						D			

- Application for Review
- Vacation and Abandonment
- Tentative Map

Note: Note: 11 Where a ny form of a specific application requires one of these notice types, it is marked with ~'. See specific application type for full details. 22 Where a Commission table cell shows "RD," consult the specific procedure for information on when the Commission renders the final decision, rather than 24 Other a Commission table cell shows "RD," consult the specific procedure for information on when the Commission renders the final decision, rather than 25 Other a Commission table cell shows "RD," consult the specific procedure for information on when the Commission renders the final decision, rather than 25 Other a Commission table cell shows "RD," consult the specific procedure for information on when the Commission renders the final decision, rather than 26 Other a Commission table cell shows "RD," consult the specific procedure for information on when the Commission renders the final decision, rather than 26 Other a Commission table cell shows "RD," consult the specific procedure for information on when the Commission renders the final decision, rather than 27 Other a Commission table cell shows "RD," consult the specific procedure for information on when the Commission renders the final decision, rather than 27 Other a Commission table cell shows "RD," consult the specific procedure for information on when the Commission renders the final decision, rather than 28 Other a Commission table cell shows "RD," consult the specific procedure for information on when the Commission renders the final decision, rather than 28 Other a Commission table cell shows "RD," consult the specific procedure for information on when the Commission renders the final decision, rather than 29 Other a Commission table cell shows "RD," consult the specific procedure for the commission table cell shows "RD," consult the specific procedure for the commission table cell shows "RD," consult the specific procedure for the commission table cell shows "RD," consult table cell shows "RD," consult table cell shows

Application Processing

(see also Tentative Map (TM) calendar for TM's without companion Land Use Applications)							
1st Appt	1 st Follow-Up	Application Materials	TAB/CAC Meeting Dates	2 nd Follow-Up	Application Materials	TAB/CAC Meeting Dates	
	(2nd Appt)	Due ^{1,2}	PC/BCC Meeting Dates	(3rd Appt)	Due ^{1,2}	PC/BCC Meeting Dates	
11/18/2024	11/25/2024	11/26/2024	Jan. 2, 2025 - Whitney	12/23/2024	12/24/2024		
11/19/2024	11/26/2024	11/27/2024	TAB/CAC*	12/24/2024	12/26/2024 ³		
					(holiday)	January 28-30, 2025 TAB/CAC	
11/20/2024	11/27/2024	12/2/2024 ³	Jan. 21&22, 2025 PC/BCC	12/24/2024 ³	12/26/2024 ³		
		(holiday)		(holiday)	(holiday)	February 18&19, 2025 PC/BCC	
11/21/2024	11/27/2024 ³	12/2/2024	*All other TAB/CAC cancelled	12/26/2024	12/30/2024		
	(holiday)		due to holiday				
12/2/2024	12/9/2024	12/10/2024		1/6/2025	1/7/2025		
12/3/2024	12/10/2024	12/11/2024	Jan. 14-16, 2025 TAB/CAC	1/7/2025	1/8/2025	February 11-13, 2025 TAB/CAC	
12/4/2024	12/11/2024	12/12/2024	1	1/8/2025	1/9/2025		
12/5/2024	12/12/2024	12/16/2024	February 4&5, 2025 PC/BCC	1/9/2025	1/13/2025	March 4& 5 2025 PC/BCC	
12/16/2024	12/23/2024	12/24/2024		1/21/2025 ³	1/22/2025		
				(holiday)			
12/17/2024	12/24/2024	12/26/2024 ³	Jan. 28-30, 2025 TAB/CAC	1/21/2025	1/22/2025	February 25-27, 2025 TAB/CAC	
		(holiday)	_				
12/18/2024	12/26/2024 ³	12/30/2024	Feb. 18&19, 2025 PC/BCC	1/22/2025	1/23/2025	March 18&19 2025 PC/BCC	
	(holiday)						
12/19/2024	12/26/2024	12/30/2024		1/23/2025	1/27/2025		
12/30/2024	1/6/2025	1/7/2025		2/3/2025	2/4/2025		
12/31/2024	1/7/2025	1/8/2025	7	2/4/2025	2/5/2025		
1/1/2025 *	1/8/2025	1/9/2025	Feb. 11-13, 2025 TAB/CAC	2/5/2025	2/6/2025	March 11-13, 2025 TAB/CAC	
holiday							
NO			March 4&5 2025 PC/BCC			April 1&2 2025 PC/BCC	
APPOINTMENTS							
1/2/2025	1/9/2025	1/13/2025]	2/6/2025	2/10/2025		
1/13/2025	1/21/20253	1/22/2025		2/18/20253	2/19/2025		
	(holiday)		Feb. 25-27, 2025 TAB/CAC	(holiday)		March 25-27, 2025 TAB/CAC	
1/14/2025	1/21/2025	1/22/2025	1	2/18/2025	2/19/2025		
1/15/2025	1/22/2025	1/23/2025	March 18&19 2025 PC/BCC	2/19/2025	2/20/2025	April 15&16, 2025 PC/BCC	
1/16/2025	1/23/2025	1/27/2025	1	2/20/2025	2/24/2025		

Applications must go to hearing within 65 days of acceptance. 45 days for Tentative Map

- PC meetings:
 - 1st and 3rd Tuesday
- BCC meetings:
 - 1st and 3rd Wednesday
- TAB/CAC meetings:
 - 3 weeks prior to the PC/BCC meetings
 - 2 TAB/CAC meetings before PC/BCC

Notification

- NRS and Title 30
 - Sets standards for meeting notification
 - <u>Mailed Notification</u>: Notification cards for TAB/CAC meetings is a courtesy. NRS time requirements are prior to PC/BCC meeting
 - <u>Posted Notification</u>: Notification of the TAB/CAC meeting is official by the posting of the agenda by the TAB/CAC secretary

Notification of an item held at PC/BCC is official by the announcement made at that meeting, not at the TAB/CAC meeting

 <u>Renotification</u>: Applications will be renotified in between meetings when heard by both the PC and BCC. Renotification is also required after the 3rd meeting of an application being held, or 85 days

Please encourage all interested parties of an application to attend the PC and BCC meetings


Notification

- Notices are mailed by the County a minimum of 10 calendar days prior to the PC/BCC meeting
- Newspaper notices are advertised a minimum 10 calendar days prior to the PC/BCC meeting
- Rezone/Zone Change signs must be installed at least 10 calendar days prior to the PC/BCC meeting
- Agenda, including TAB/CAC agendas, must be posted 3 working days prior to the meeting. Posting includes website, community center and the County Commission Chambers for PC/BCC meeting
 - Cannot count the day of the meeting
 - Must posted by 9 a.m.

Mailed Notices

- Zone Change:
 - NRS 278
 - 750 foot radius and 30 separate property owners
 - Clark County
 - 1,500 foot radius and 100 unique property owners
- <u>Use Permits and Other Application Types:</u>
 - NRS 278
 - 500 foot radius or 30 separate property owners
 - Clark County
 - 1,500 foot radius or 100 unique property owners
 - **2,500 foot radius to expand the Gaming Enterprise District per NRS

Mailed Notices



Public Meeting Requirements

30.06.02 SUMMARY TABLE OF REVIEW PROCEDURES

Table 30.06-1: Summary Table of Review Procedures

KEY: R= Review and Recommendation D= Review and Decision				[brackets]= Public Hearing ✓= required						
				Noti	ce ^[1]		Review and Decision-Making Bodies			
Procedure	Reference	Pre-Submittal Conf.	Newspaper	Mailed	Posted	Sign	Dept. and/or Agency Staff	Town Boards	Commission থে	Board
PLAN AND ORDINANCE A	MENDMEN	TS								
Master Plan Amendment	§30.06.04A	√ [3]	~	1	✓		R	R	[D]	[D]
Rezone (Zone Change)	§30.06.04B	√ [3]	~	~	~	1	R	R	[R]	[D]
Title 30 Text Amendment	§30.06.04C				~		R	R	[R]	[D]
APPLICATION TYPES										
Admin. Design Review	§30.06.05A						D			
Design Review	§30.06.05B	✔[3]		~	~		R	R	[R]/[D]	[D]
Planned Unit Development (PUD)	§30.06.05C	✔[3]		*	~		R	R	[R]	[D]
Special Use Permit	§30.06.05D	√ [3]	√ [3]	~	~	¥₿I	R	R	[R]/[D]	[D]
Concept Specific Plan	§30.06.05E	~		~	~	×	R	R	[R]	[D]
Specific Plan	§30.06.05F			~	~	✓	R	R	[R]	[D]
Temporary Use	§30.06.05G						D			
FLEXIBILITY AND RELIEF										
Admin. Extension of Time	§30.06.06A						D			
Extension of Time	§30.06.06B			×	×		R	R	[D]	[D]
Minor Deviation	§30.06.06C						D			
Variance	§30.06.06D			~	~		R	R	[R]/[D]	[D]
Waiver of Conditions	§30.06.06E			√ [3]	~		R	R	[D]	[D]
Waiver of Development Standards	§30.06.06F			~	~		R	R	[R]/[D]	[D]
SIGN PROCEDURES										
Sign Design Review	§30.06.07A			×	~		R		[D]	[D]
Administrative Sign Design Review	§30.06.07B						D			
OTHER APPLICATIONS										
Annexation	§30.06.08A			1	~		R	R		D
Title 30: Unified Develop August 2023	ment Code								2:	19

- Town Advisory Board/Citizens Advisory Council
 - Recommending body
- Planning Commission
 - Final action unless appealed, or recommending body
- Board of County Commissioners
 - Final action

Staff Reports

101/08/25 BCC AGENDA SHEET

PUBLIC HEARING APP. NUMBER/OWNER/DESCRIPTION OF REQUEST JUC-24-0647/LAS VEGAS SPORTS CORPORATION:

<u>IUSE PERMIT</u> for a recreational facility (table tennis). <u>WAIVER OF DEVELOPMENT STANDARDS</u> to allow modified driveway design standards. <u>DESIGN REVIEW</u> for a proposed private recreational facility in an RS20 (Residential Single-Family 20) Zone on 1.55 acres in an RS20 (Residential Single-Family 20) Zone.

[Generally located on the south side of Desert Inn Road and the west side of Westwind Road within Spring Valley. JJ/lm/kh (For possible action)

RELATED INFORMATION:

APN: 163-13-104-006

WAIVER OF DEVELOPMENT STANDARDS:

- a. Reduce the minimum departure distance from the intersection of Desert Inn Road and Westwind Road to 28 feet where 190 feet is the standard per Section 30.04.08 and Uniform Standard Drawing 222.1 (an 85% reduction).
- Reduce the throat depth for a driveway along Westwind Road to 14 feet where a minimum of 25 feet is required per Section 30.04.08 Uniform Standard Drawing 222.1 (a 44% reduction).

LAND USE PLAN:

SPRING VALLEY - RANCH ESTATE NEIGHBORHOOD (UP TO 2 DU/AC)

BACKGROUND: Project Description

General Summary

- Site Address: 5825 Desert Inn Road
- Site Acreage: 1.55
- · Project Type: Private recreational facility
- Number of Stories: 1
- Building Height (feet): 28
- Square Feet: 5,980
- Parking Required/Provided: 12/12
- Sustainability Required/Provided: 7/7

Site History & Request

The site had been developed as a single-family residence that was demolished in 2019 and is now vacant. A use permit for a 4,960 square foot private recreational facility (table tennis) was Meeting date and hearing body

General description of requested applications and project description

Initials of County Commissioner/Planner/Public Works
 *Planner contact can be found on Comprehensive
 Planning's webpage under Contact Us

More detailed description with applicable code sections

Summary description of project

approved by action of UC-23-0018. The site has been redesigned to move the recreational facility (table tennis) building to the north portion of the site and take access to Westwind Road. The southern portion of the site is to remain undeveloped at this time and possibly be subdivided for future residences (MSM-24-600100).

Site Plan

The plan depicts the proposed building and development located at the northeast corner of the site. Access to the site is from Westwind Road and is set back 76 feet (front). The building is set back 15.5 feet from Desert Inn Road (street side), and 30 feet from the east (rear) property line (APN 163-13-104-005). A 35 foot wide commercial driveway is provided 29 feet from Desert Inn Road. There are 12 parking spaces provided where 12 parking spaces are required located on the east side of the building. The trash enclosure is located north of the driveway and set back over 200 feet from the south property line. There is an existing attached sidewalk and gDesert Inn Road and the northeastern portion of Westwind Road. The existing attached sidewalks are to remain, with a proposed detached sidewalk to be installed south of the proposed driveway, along the southeastern portion of the site, adjacent to Westwind Road.

Landscaping

The plan depicts existing 6 foot high walls along the south and west property lines adjacent to existing residences. There is a 10 foot wide landscape strip located adjacent to Desert Inn Road, and a 15 foot wide landscape strip is adjacent to Westwind Road north of the proposed driveway, along with a 15 foot wide landscape strip with a detached sidewalk located south of the proposed driveway. Trees are located on both sides of the detached sidewalk area. Parking lot landscaping is provided and includes Mulga Acacia trees. Located along the west property line adjacent to APN 163-13-104-005, there is a proposed 8 foot high decorative block wall and a 15 foot wide landscape strip with 2 rows of trees. Twenty feet south of the proposed building, there is an 8 foot high screen wall bisecting the parcel from the southerly undeveloped portion of the site along with a 15 foot wide landscape strip with 2 rows of trees (Mulga Acacia).

Elevations

The plan depicts a proposed recreational building with a modern design that includes a midcentury modern sloped roof entry feature that has an overall height of 28 feet. The body of the building has a flat roof with parapet walls to screen roof mounted mechanical equipment with an overall height of 20 feet. The front (east) of the building includes a storefront entry and windows. The north elevation (Desert Inn Road) includes recessed walls and windows. There are no windows on the south and west elevation. All elevations include decorative enhancements, which include but are not limited to recessed walls with awnings 3 feet to 6 feet wide to create shaded walkways, pop-out columns, painted stucco accent features in tones of beige and desert tan with gray accents, and metal canopies.

Floor Plans

The plan depicts a 5,980 square foot open floor plan for 6 tables for table tennis. The remainder of the building includes restrooms, storage, and an office. Description of existing and/or proposed components of the project based on information provided by applicant and shown on plans

Staff Reports

Staff Reports

<u>Applicant's Justification</u> The applicant indicates that the proposed use was previously approved, and the site has been redesigned per prior recommendation. The site will be divided into 3 parcels in the future with the proposed use located at the northeast corner of the site. The driveway has been moved from Desert Inn Road to Westwind Road to relieve the blocking of traffic along Desert Inn Road.

Prior Land Use Requests

This Land Ost Requests							
Application	Request	Action	Date				
Number	-						
UC-23-0018	Private recreational facility (table tennis club)	Approved by PC	September 2023				
ZC-1248-03	Reclassified 1.6 acres to CRT zoning to convert a single-family residence into an office and office center - expired		October 2003				

Surrounding Land Use

	Planned Land Use Category	Existing Land Use		
North	Ranch Estate Neighborhood (up to 2 du/ac)	RS20	Undeveloped	
South & East	Ranch Estate Neighborhood (up to 2 du/ac)	RS20 (NPO-RNP)	Single-family residential	
West	Ranch Estate Neighborhood (up to 2 du/ac)	RS20 (NPO-RNP)	Undeveloped & single- family residential	

Related Applications

Application Request Number VS-24-0648 A request to vacate and abandon the west 5 feet of Westwind Road is a companion item on this agenda.

STANDARDS FOR APPROVAL:

The applicant shall demonstrate that the proposed request is consistent with the Master Plan and is in compliance with Title 30

Analysis

Comprehensive Planning <u>Use Permit</u>

A special use permit is considered on a case by case basis in consideration of the standards for approval. Additionally, the use shall not result in a substantial or undue adverse effect on adjacent properties, character of the neighborhood, traffic conditions, parking, public improvements, public sites or right-of-way, or other matters affecting the public health, safety, and general welfare; and will be adequately served by public improvements, facilities, and services, and will not impose an undue burden.

Summary of applicant's justification for approval of the project

List of prior applications

Summary of surrounding designations and uses

Related applications on the same agenda

Staff Reports

The proposed recreational facility as a special use is an allowable request in a residential zoning district that, if approved, will be constructed to commercial standards per building Codes. The adjoining properties to the east, south, and west are all developed as single-family residences on half acre minimum lots. Except at the corners of the arterial streets and 2 converted residences on the north side of Desert Inn Road, the developed properties along Desert Inn Road from Jones Boulevard to Decatur Boulevard are developed with residential uses (there are a few undeveloped parcels). The redesign of the site has placed the proposed use farther away from the existing residential uses to the south, and the potential for future residential development on the southerly portion of the site will provide additional buffer for the intended use. For these reasons, staft has no objection to the proposed use.

Waiver of Development Standards

The applicant shall have the burden of proof to establish that the proposed request is appropriate for its proposed location by showing the following: 1) the use(s) of the area adjacent to the subject property will not be affected in a substantially adverse manner; 2) the proposal will not materially affect the health and safety of persons residing in, working in, or visiting the immediate vicinity, and will not be materially detrimental to the public welfare; and 3) the proposal will be adequately served by, and will not create an undue burden on, any public improvements, facilities, or services.

Design Review

Development of the subject property is reviewed to determine if 1) it is compatible with adjacent development and is harmonious and compatible with development in the area; 2) the elevations, design characteristics and others architectural and aesthetic features are not unsightly or undesirable in appearance; and 3) site access and circulation do not negatively impact adjacent roadways or neighborhood traffic.

The property was originally approved for the intended use as a recreational facility (table tennis) under the previous Title 30 standards. The proposed development has updated the site moving the use to the northeast corner of the site. The current Title 30 standards require additional consideration for surrounding uses and buffering. The structure meets the intent of the current Title 30 Codes and is complementary to the existing residential uses and meets all building development standards. However, since staff cannot recommend approval of the waiver of development standards relating to the modified driveway design standards, staff cannot support the design review.

Public Works - Development Review

Waiver of Development Standards #1a

Staff cannot support the reduction of the departure distance on Westwind Road. Staff has concerns with the traffic coming off of Desert Inn Road as well as the residential traffic to the south being in conflict with movements from the commercial driveways on Westwind Road. Lastly, the reduction is self-imposed as the applicant is creating the problem with the way they are designing the parcel. Additional parcels to the south could accommodate the site allowing for an increase in departure distance. Analysis of project, includes Public Works. Other agencies may be included as well, depending on the project

Waiver of Development Standards #1b

Staff finds the reduced throat depth for the commercial driveway on Westwind Road will result in the stacking of vehicles in the right-of-way. The parking stalls adjacent to the commercial driveway will increase the chance of collisions from vehicles backing out and vehicles entering the site. Therefore, staff cannot support this request.

Staff Recommendation

Approval of the use permit; denial of the waiver of development standards and design review.

If this request is approved, the Board and/or Commission finds that the application is consistent with the standards and purpose enumerated in the Master Plan, ∏fitle 30, and/or the Nevada Revised Statutes

PRELIMINARY STAFF CONDITIONS:

Comprehensive Planning

If approved:

- Expunge UC-23-0018;
- Certificate of Occupancy and/or business license shall not be issued without approval of a Certificate of Compliance.
- Applicant is advised within 2 years from the approval date the application must commence or the application will expire unless extended with approval of an extension of time; a substantial change in circumstances or regulations may warrant denial or added conditions to an extension of time; the extension of time may be denied if the project has not commenced or there has been no substantial work towards completion within the time specified; changes to the approved project will require a new land use application; and the applicant is solely responsible for ensuring compliance with all conditions and deadlines.

Public Works - Development Review

- Drainage study and compliance;
- Traffic study and compliance;
- The installation of detached sidewalks will require the vacation of excess right-of-way and granting necessary easements for utilities, pedestrian access, streetlights, and traffic control devices.

Fire Prevention Bureau

 Applicant is advised that fire/emergency access must comply with the Fire Code as amended.

Clark County Water Reclamation District (CCWRD)

 Applicant is advised that a Point of Connection (POC) request has been completed for this project; to email sewerlocation@cleanwaterteam.com and reference POC Tracking #0443-2023 to obtain your POC exhibit; and that flow contributions exceeding CCWRD estimates may require another POC analysis.

Staff Reports

Staff recommendation- portions of an application may be approval and others denial

Draft conditions of approval

Reviewing Departments & Agencies


- Building Department
- Department of Public Works Development Review
 - Compliance with off-site development standards per Title 30
 - Right-of-Way dedication and vacation of public roads and easements
 - Drainage Drainage Studies and Off-site plans
 - Traffic Traffic Studies & Traffic mitigation plans/studies
- Department of Aviation
- Southern Nevada Health District
 - Septic concerns
- Clark County Water Reclamation District
- Las Vegas Valley Water District
- Clark County School District
- And more...

APPLICATION MEETING INFORMATION CLARK COUNTY COMPREHENSIVE PLANNING DEPARTMENT IMPORTANT INFORMATION ON MANDATORY MEETINGS APPLICATION NUMBER(s): TOWN ADVISORY BOARD/CITIZENS ADVISORY COUNCIL (TAB/CAC) TAB/CAC: Choose an item Date: Click or tap to enter a date.	TAB/CAC M	eetings
Location: <u>Refer to listing on other side</u> Draft staff reports: <u>Available 3 business days prior to the TAB/CAC meeting on the following website <u>https://clark.county.vv.gov/TAB/CAC.foromation</u> Once on page, select appropriate TAB/CAC to view posted agends and supporting material PLANNING COMMISSION (PC) Date: Click or tap to enter a dateTime: <u>7:00 PM</u> Location: <u>500 S. Grand Central Pkwy, Commission Chambera</u> Staff reports: <u>Available 3 business days prior to the PC meeting on the following website <u>https://clark.county.vv.gov/agendas</u> BOARD OF COUNTY COMMISSIONERS (BCC) Date: Click or tap to enter a dateTime: <u>9:00 AM</u> Location: <u>500 S. Grand Central Pkwy, Commission Chambera</u> Staff reports: <u>Available 3 business days prior to the BCC meeting on the following website <u>https://clark.county.vv.gov/agendas</u> BOARD OF COUNTY COMMISSIONERS (BCC) Date: Click or tap to enter a dateTime: <u>9:00 AM</u> Location: <u>500 S. Grand Central Pkwy, Commission Chambera</u> Staff reports: <u>Available 3 business days prior to the BCC meeting on the following website <u>https://clark.county.vv.gov/agendas</u> Please Note: All meetings are mandatory for ALL applications. PC/BCC meeting information will be emailed to the correspondent on file. Project revisions and/or falure to appear at any meeting may result in delays and/or extra expense. You (or your representative) must be prepared to make a presentation and answer questions about your application at the Town Board, PC and/or BCC meeting. The Town Boards, PC and/or BCC are provided copies of the staff report for your item, but NOT copies of the plans or paperwork that you have submitted. You MUST bring copies of all necessary plans and documentation to make a complete presentation of your item to the Town Board, PC and/or BCC. This includes, but is not limited to: Site plans - Landscape plans - Elevations - Floor plans - Photos - Renderings If you cannot adequately present and discuss your project, or if you do not bring copies of the necessary plans, this could r</u></u></u></u>	 Meeting dates and location Back of form with TAB/CAC Contact and locations Instructions for applicant regarding meeting attendance 	Description Description <thdescription< th=""> <thdescription< th=""></thdescription<></thdescription<>

TAB/CAC Meetings

Project documents are uploaded at the time of application and can be found on the Comprehensive Planning webpage under "Services-Land Use Documents"







Land Use Document Search

TAB/CAC Meetings

Go to <u>Accela Citizen Access (ACA)</u> to search applications on file with the Department. Through ACA, you can obtain the status of an application in addition to other general information. To search for a specific application, you will need to know the record number, parcel number, or parcel address.

Use our Document Image Search Site to access the following:

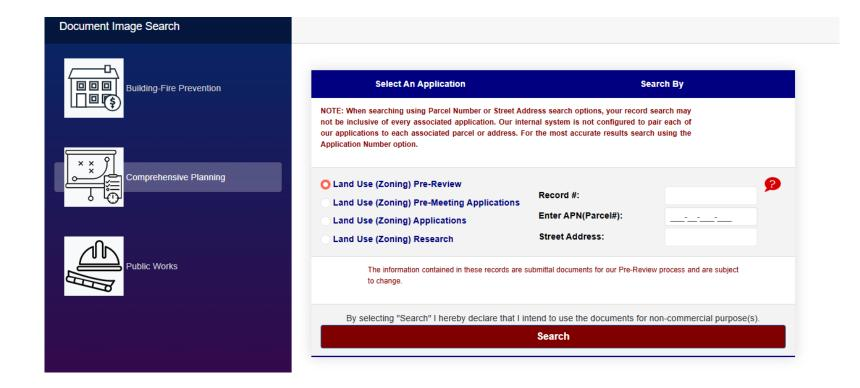
Land Use (Zoning) Pre-Review to access submittal documents for our Pre-Review records prior to formal acceptance. Land Use (Zoning) Pre-Meeting Applications to access documents for records that are currently being processed by the department. Land Use (Zoning) Applications to access documents related to records that are complete and no longer being processed by the department. Land Use (Zoning) Research to access documents such as agendas, ordinances, development agreements, minutes, and notice of final actions.

Click here for a complete list of application types and use the below reference table to assist with searching a particular application.

LAND USE (ZONING) APPLICATIONS RECORD TYPES				
Application Type/Subtype	Application Number Formatting Guide		atting Guide	
	Previous App No.	Current App No.	Record Search Entry	
Administrative (all subtypes)	ADR-0123-15	ASR-14-900123	15-900123	
Agenda Items	AG-0014-13	AG-13-900014	13-900014	
Comprehensive Plan/Amendment	PA-0084-17	PA-17-700084	17-700084	
Comprehensive Plan/Update	CP-0085-17	CP-17-900085	17-900085	
Development Agreement	DA-0678-14	DA-14-0678	14-0678	
Land Use (except Land Use/Other)	WS-1514-16	WS-16-1514	16-1514	
Land Use/Other	ET-0078-16	ET-16-400078	16-400078	



TAB/CAC Meetings



Planner's Role at TAB/CAC Meetings

- Staff is a resource not an advocate
- Staff is there to explain code requirements
- Staff will not know the details of every application. This is the applicant's responsibility.

- Take time to understand the project
- Identify if components of the application are reliant on or independent from one another
- Review staff's recommendation and conditions
- Recommendations should be clear
- Conditions must be enforceable

Projects with multiple components often have related components

UC-24-0683-CMR REALTY, LLC: USE PERMITS for the following: 1) multi-family residential development; 2) office; and 3) personal services.

WAIVERS OF DEVELOPMENT STANDARDS for the following: 1) reduce street landscaping; and 2) alternative driveway geometrics.

DESIGN REVIEW for a proposed mixed-use development on 10.54 acres in a CR (Commercial Resort) Zone. Generally located on the east side of Valley View Boulevard and the west side of Procyon Street, south of Spring Mountain Road and north of Twain Avenue within Paradise. JJ/hw/kh (For possible

action)

WS-24-0476-DUARTE, EMIE:

HOLDOVER WAIVERS OF DEVELOPMENT STANDARDS for the following: 1) reduced setback; 2) increase wall height; and 3) reduce building separation for existing accessory structures in conjunction with an existing single-family residence on 0.16 acres in an RS5.2 (Residential Single-Family 5.2) Zone. Generally located on the west side of Fernbrook Road, 250 feet north of Greengrove Drive within Spring Valley. MN/my/kh (For possible action)

In this example, each component is unrelated

WS-24-0476-DUARTE, EMIE: HOLDOVER WAIVERS OF DEVELOPMENT STANDARDS for the following: 1) reduced setback; 2) increase wall height; and 3) reduce building separation for existing accessory structures in conjunction with an existing single-family residence on 0.16 acres in an RS5.2 (Residential Single-Family 5.2) Zone. Generally located on the west side of Fernbrook Road, 250 feet north of Greengrove Drive within Spring Valley. MN/my/kh (For possible action)

This means you can recommend approval/denial of each component

In this example, some components are related

UC-24-0683-CMR REALTY, LLC:

USE PERMITS for the following: 1) multi-family residential development; 2) office; and 3) personal services.

WAIVERS OF DEVELOPMENT STANDARDS for the following: 1) reduce street landscaping; and 2) alternative driveway geometrics.

DESIGN REVIEW for a proposed mixed-use development on 10.54 acres in a CR (Commercial Resort) Zone. Generally located on the east side of Valley View Boulevard and the west side of Procyon Street, south of Spring Mountain Road and north of Twain Avenue within Paradise. JJ/hw/kh (For possible action)

This means your recommendation for one component must be the same for a related component. For instance:

- Use permits can stand by themselves
- Design review is related to the waivers

Review staff's recommendation and preliminary staff conditions

Staff Recommendation		
Approval of use permit #1; denial of use permit #2, waiver of development standards, and design		
review.		

Recommendations:

- Approve
- Approve. Add/revise condition X
- Approve. Delete condition X
- Deny
- Approve X / Deny X
- Hold to a specific date

PRELIMINARY STAFF CONDITIONS:

Comprehensive Planning

- Provide decorative features (columns, accent tiles, veneer stone, etc.) at the base of the gasoline canopy posts to match the exterior of the convenience store.
- Certificate of Occupancy and/or business license shall not be issued without approval of a Certificate of Compliance.
- Applicant is advised within 2 years from the approval date the application must commence or the application will expire unless extended with approval of an extension of time; a substantial change in circumstances or regulations may warrant denial or added conditions to an extension of time; the extension of time may be denied if the project has not commenced or there has been no substantial work towards completion within the time specified; changes to the approved project will require a new land use application; and the applicant is solely responsible for ensuring compliance with all conditions and deadlines.

Public Works - Development Review

• Traffic study and compliance.

Conditions must be clear and enforceable.

If the recommendation is to add more landscaping

- Vague conditions:
 - Install additional landscaping
- Enforceable condition:
 - 30' wide landscaping strip with large trees 15' on center along west property line

Additional considerations:

- Some conditions cannot be enforced
 - Ask planner if proposed condition(s) is (are) feasible
- Project proposals, recommendations, and/or conditions may conflict with other codes/ordinances
 - Example: Reduce accessory structure side setback to zero feet
 - Application can be approved but there is no guarantee building permit will be issued due to Building/Fire codes
 - Planners are not familiar with Building or Fire codes, and drainage or traffic requirements
- Conditions cannot be added to denied projects
- Designing at the podium may necessitate additional land use and may delay overall processing time

Questions?